Erratum: What does the interface on the fresh-saltwater distribution map of the Belgian coastal plain represent?

Alexander VANDENBOHEDE1*, Kristine WALRAEVENS1, William DE BREUCK2

1 Dept. Geology and Soil Sciences, Ghent University, Krijgslaan 281 (S8), B-9000 Gent, Belgium, Tel: 32-9-2644652, Fax: 32-9-2644653

2 Faculty of Sciences, Ghent University, K. L. Ledeganckstraat 35, B-9000 Gent, Belgium

In the paper published in Geologica Belgica (2015) 18/1: 31-36, the wrong figures 4 and 7 were published. Figure 4 gave an example with a smaller transition zone than described in the text and figure 7 was a different example. The correct figures are given below.

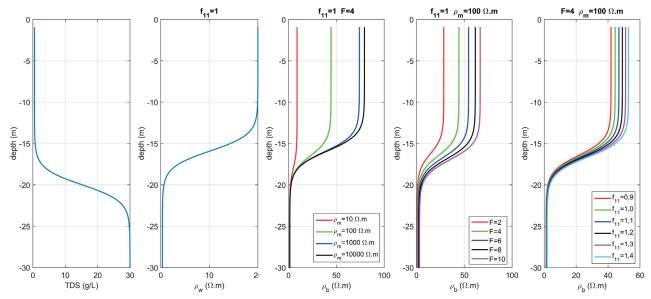

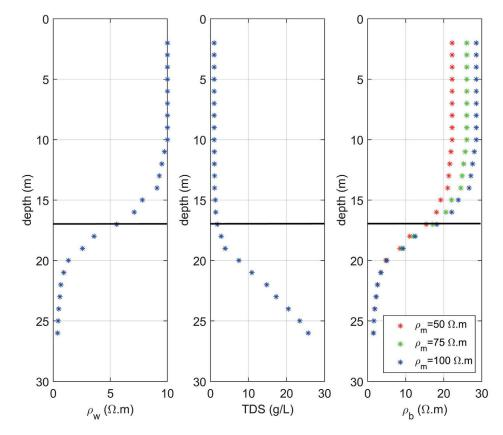


Figure 4. Hypothetical salinity profile and the resulting pore water and bulk resistivity as a function of depth for a range of values of F, ρ_m and f_{11} .





Erratum received 01.09.2015, available on line 07.09.2015.

^{*} corresponding author: avdenboh@yahoo.co.uk